

KEELBOAT WINTER SERIES

Incorporating the VALMADRE CUP

10th June to 12th August 2023

SAILING INSTRUCTIONS (SIs)

Organising Authority (OA) Fremantle Sailing Club (FSC)

The notation '[NP]' in a rule means that a boat may not protest another boat for breaking that rule. This changes RRS 60.1(a).

1. RULES

- 1.1. The event is governed by the rules as defined in The Racing Rules of Sailing (RRS).
- 1.2. Boats shall comply with AS Special Regulations Part 1, Category 5.
- 1.3. RRS 40.1 applies. Competitors sailing doublehanded shall wear a PFD at all times whilst afloat.
- 1.4. Appendix T Arbitration shall apply.
- 1.5. **Sails**

Boats competing in Division 6 (Jib and Main) shall use working foresails so as the luff is attached along the forestay(s).

2. CHANGES TO SAILING INSTRUCTIONS

Any change to the Sailing Instructions will be posted before 0830 on the day it will take effect, except that any change to the schedule of races will be posted by 1800 on the day before it will take effect.

3. COMMUNICATIONS WITH COMPETITORS

- 3.1. Notice to Competitors (NTC) will be posted on the online Official Noticeboard (ONB) located at:
 - https://fsc.com.au/keelboat-winter-series/
- 3.2. On the water, the Race Committee will make courtesy broadcasts to competitors on VHF 72.
- 3.3. While racing from the first warning signal until the end of the last race of the day, except in an emergency, a boat shall not make voice or data transmissions and shall not receive voice or data communication that is not available to all boats.

4. CODE OF CONDUCT [DP]

Competitors and support persons shall comply with reasonable requests from race officials.

SIGNALS MADE ASHORE

- 5.1 Signals made ashore will be displayed on the main flag mast on the lawn at the western side of the Clubhouse.
- 5.2 When flag AP is displayed ashore, '1 minute' is replaced with 'not less than 1 hour' in Race Signals AP.
- 3.6. Refer Attachment D Heavy Weather Course Start.








6. SCHEDULE OF RACES

6.1. Dates of racing below:

| 1 st Warning Signal | Division | Event |
|--------------------------------|----------------|---|
| Saturday, 10 June 2023 | | |
| 1300 | Division 1 | R1 - Performance Series |
| 1305 | Division 2 | R1 - Performance Series |
| 1310 | Division 6 J&M | R1 - Performance Series |
| Saturday, 24 June 2023 | | |
| 0920 | Division 1 | R2 - Valmadre Cup Series / Arlene Race |
| 0925 | Division 2 | R2 - Valmadre Cup Series / Arlene Race |
| 0930 | Division 6 J&M | R2 - Valmadre Cup Series / Arlene Race |
| Saturday, 01 July 2023 | | |
| _1300 | Division 1 | R3 - Performance Series |
| 1305 | Division 2 | R3 - Performance Series |
| 1310 | Division 6 J&M | R3 - Performance Series |
| Saturday, 08 July 2023 | | |
| 0920 | Division 1 | R4 - Valmadre Cup Series / Ensign Race |
| 0925 | Division 2 | R4 - Valmadre Cup Series / Ensign Race |
| 0930 | Division 6 J&M | R4 - Valmadre Cup Series / Ensign Race |
| Saturday, 15 July 2023 | | |
| 1300 | Division 1 | R5 - Performance Series |
| _1305 | Division 2 | R5 - Performance Series |
| _1310 | Division 6 J&M | R5 - Performance Series |
| Saturday, 22 July 2023 | | |
| 0920 | Division 1 | R6 - Valmadre Cup Series / Mayflower Race |
| 0925 | Division 2 | R6 - Valmadre Cup Series / Mayflower Race |
| 0930 | Division 6 J&M | R6 - Valmadre Cup Series / Mayflower Race |
| Saturday, 05 August 202 | 3 | |
| _1300 | Division 1 | R7 - Performance Series |
| _1305 | Division 2 | R7 - Performance Series |
| 1310 | Division 6 J&M | R7 - Performance Series |
| Saturday, 12 August 202 | 3 | |
| 0920 | Division 1 | R8 - Valmadre Cup Series / Volodora Race |
| 0925 | Division 2 | R8 - Valmadre Cup Series / Volodora Race |
| 0930 | Division 6 J&M | R8 - Valmadre Cup Series / Volodora Race |

- 6.2. To alert boats that a race or sequence of races will begin soon, the orange starting line flag will be displayed with one sound at least five minutes before a warning signal is made.
- 6.3. On the last scheduled day of racing, no warning signal will be made after 1100.

7. CLASS FLAGS



8. RACING AREA

Refer Attachment A





9. COURSES & MARKS

- 9.1. Refer Attachment B
- 9.2. The course to be sailed will be designated by an international numeral pennant corresponding to that course number, displayed below the relevant class flag.

9.3 **Day Buoy**

When a Day Buoy is listed in the course, it will be an inflatable yellow marker buoy situated approximately one nautical mile to windward of the starting line. No later than the warning signal, the Race Committee vessel will display a red (to port) or green (to starboard) flag indicating the required side to round.

9.4 **Temporary Mark**

An inflatable red buoy or a pole displaying Code Flag M may be used to indicate a temporary mark.

9.5 **Missing Mark**

If a mark of the course is missing or out of position and has not been substituted with a temporary mark, boats shall correctly round or pass (as appropriate) the GPS position of the missing mark's stated location in the specified direction.

10. OBSTRUCTIONS

The following areas are designated as obstructions. Refer Attachment C

Swanbourne Military Exercise Area (Area A)

While racing, boats shall not enter an area bounded by a line joining Swanbourne exclusion zone buoy (NW) and Swanbourne exclusion zone buoy (SW) and lines to the shore due east of these points.

- SW Buoy 31° 58.875'S 115° 43.345'E
- NW Buoy 31° 56.545'S 115° 43.346'E

Gage Roads Deepwater Channel (Area B)

While racing, boats shall not enter an area bounded by a line from the following waypoints:

- SE 32° 0.392'S 115° 41.698'E
- NE 31° 58.553'S 115° 41.668'E
- NW 31° 57.731'S 115° 40.337'E

Fremantle Harbour Entrance (Area C)

While racing, boats shall not enter an area bounded by the lines joining Green No. 1 Harbour Entrance Buoy, Red 'Á' Harbour Entrance Buoy, Red 'C' Harbour Entrance Beacon and Green No 3 Harbour Entrance Beacon.

- Red A Entrance Buoy 32° 3.316'S 115° 43.025'E
- Green No. 1 Entrance Buoy 32° 3.443'S 115° 43.044'E

11. THE START

- 11.1. The starting line will be between a mast displaying an orange flag on the Race Committee vessel (see also Attachment D Heavy Weather Course Start) and the course side of either a yellow inflatable mark or a FSC Club Mark.
- 11.2. [DP] Boats whose warning signal has not been made shall avoid the starting area during the starting sequence for other races.
- 11.3. A boat that does not start within 5 minutes after her starting signal will be scored Did Not Start (DNS) without a hearing. This changes RRS A5.1 and A5.2
- 11.4. When a General Recall is signalled, the warning signal for a new start for the first recalled fleet will be made at the starting signal of the last fleet in the original sequence. New starts for other recalled fleets will follow in the order thereafter. A







General Recall signal will be displayed for one minute. This changes RRS 29.2 and race signal, 'First Substitute'.

12. THE FINISH

12.1. Performance Series

a) Windward Finish

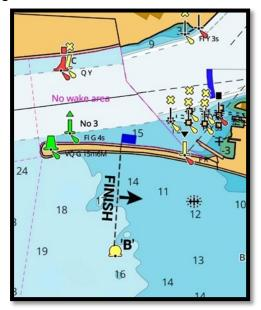
The finishing line is between a mast displaying a blue flag on the Race Committee vessel at the <u>starboard end</u> and the course side of an FSC Mark at the port end.

b) Downwind Finish

The finishing line is between a mast displaying a blue flag on the Race Committee vessel at the port end and the course side of an FSC Mark at the starboard end.

12.2. Valmadre Series

The finishing line is between FSC Mark B at the starboard end and a staff displaying a blue flag at the port end, approximately 150m east of South Mole Lighthouse as shown in the diagram below.



12.3. Prior to finishing, boats shall notify the Fremantle Race Control on VHF 72 upon rounding the last mark before the Harbour Entrance marks.

13. TIME LIMITS

- 13.1 The time limit is 1700.
- 13.2. If no boat has finished within the time limit, the race will be abandoned.

14. HEARING REQUESTS

- 14.1. The protest time limit is 60 minutes after the last boat finishes.
- 14.2. Hearing request forms are available from the Boating Office. Protests and requests for redress or reopening shall be delivered there within the time limit. Notices will be posted no later than 30 minutes after protest time limit to inform competitors of hearings in which they are parties or named as witnesses.

15. SCORING

Scoring is detailed below:

| KEELBOAT WINTER SERIES | | | | |
|------------------------------|---|--|--|--|
| Races in series | 8 | | | |
| Races to constitute a series | 3 | | | |
| Discards in series | 1 | | | |







| VALMADRE CUP SERIES | |
|------------------------------|---|
| Races in series | 4 |
| Races to constitute a series | 1 |
| Discards in series | 0 |

| PERFORMANCE SERIES | | | | |
|------------------------------|---|--|--|--|
| Races in series | 4 | | | |
| Races to constitute a series | 1 | | | |
| Discards in series | 0 | | | |

16. SAFETY [DP]

- 16.1. A boat that retires from a race shall notify the Fremantle Race Control at first reasonable opportunity.
- 16.2. Log on to Fremantle Race Control using VHF 72 no earlier than 1 hour before the first warning signal of the day.
- 16.3. Maintain a constant listening watch on VHF 72.
- 16.4. Carry an EPIRB as per DoT regulations.

17. COMMERCIAL SHIPPING

- 17.1. Particular care in keeping clear of commercial shipping shall be exercised in the following areas (at least 50m distance from all ships):
 - a) At the entrance to Fremantle Harbour.
 - b) At the northern entrance to and in the Cockburn Sound Channel.
- 17.2 Boats subject to a complaint reported by Fremantle Ports Authority (FPA) will be disqualified without a hearing. This changes RS 63.1.
- 17.3. Boats that damage an FPA or DoT mark shall immediately notify FSC Harbour Master of the time, date and nature of the damage. Any cost associated shall be borne by the owner or person in charge of the boats involved.

18. PRIZES

Refer NoR

KEY FSC CONTACTS

| | 0478 637 135 |
|-------------|--------------|
| Chris White | 0408 478 414 |
| Scott Nunn | 0478 073 452 |
| Jason Hands | 0434 539 943 |
| | Scott Nunn |

ATTACHMENTS

Attachment A - Racing Area

Attachment B - Courses & Marks

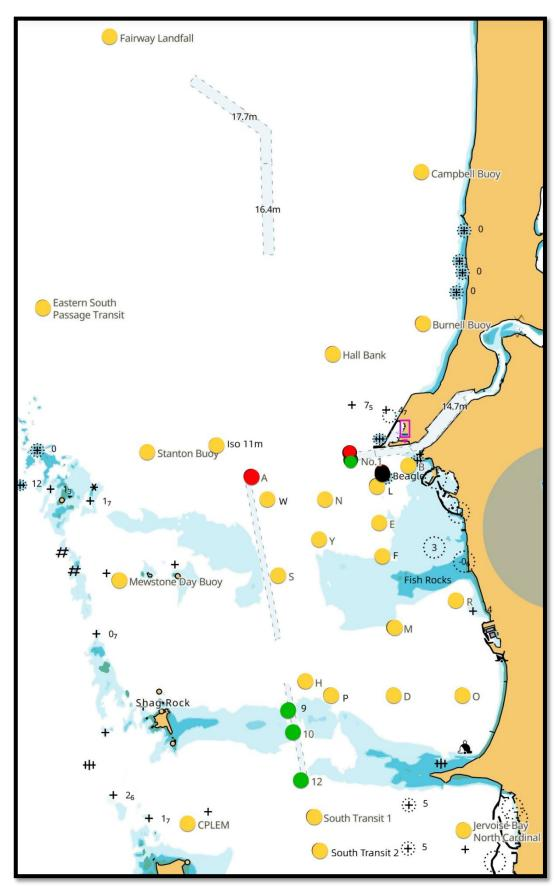
Attachment C - Obstructions

Attachment D – Heavy Weather Course Start





ATTACHMENT A RACING AREA



Not to be used for navigation







ATTACHMENT B COURSES & MARKS

PERFORMANCE SERIES COURSES 1 TO 15

| Course 1 | | | | |
|----------|------|------|-----|-----------|
| Division | 1 | 2 | JAM | Rounding |
| Start @ | L | L | L | |
| | S | S | S | Port |
| | Н | Н | | Port |
| | R | М | | Starboard |
| | Р | P | P | Starboard |
| | S | S | S | Starboard |
| | W | N | W | Starboard |
| Finish @ | L | L | L | |
| NM | 13.2 | 10.6 | 8.6 | |

| Course 4 | | | | |
|----------|------|------|-----|-----------|
| Division | 1 | 2 | JAM | Rounding |
| Start @ | L | L | L | |
| | F | F | F | Starboard |
| | W | W | Υ | Port |
| | Н | Н | Н | Port |
| | 0 | Р | | Port |
| | S | S | S | Starboard |
| | W | N | N | Starboard |
| | L | L | L | Starboard |
| Finish @ | F | F | F | |
| NM | 15.1 | 11.3 | 8.9 | |

| Course 6 | | | | |
|----------|------|------|-----|-----------|
| Division | 1 | 2 | JAM | Rounding |
| Start @ | Y | Υ | Υ | |
| | В | В | В | Port |
| | W | W | N | Port |
| | S | S | S | Port |
| | Н | Н | Н | Port |
| | M | | | Starboard |
| | Р | | | Starboard |
| | S | S | S | Starboard |
| Finish @ | L | L | L | |
| NM | 13.5 | 10.2 | 9.6 | |

| Course 3 (L) | | | | |
|--------------|-----|---|-----|-----------|
| Division | 1 | 2 | JAM | Rounding |
| Start @ | Υ | Υ | Y | |
| | S | S | S | Starboard |
| | W | N | N | Starboard |
| | В | В | L | Starboard |
| SHRT F | E | E | E | Starboard |
| | S | S | S | Starboard |
| | N | N | N | Starboard |
| Finish @ | Υ | Υ | Y | Starboard |
| NM | 8.7 | 8 | 7.1 | |

| Course 5 | | | | |
|----------|------|------|------|-----------|
| Division | 1 | 2 | JAM | Rounding |
| Start @ | F | F | F | |
| | W | N | N | Port |
| | S | S | S | Port |
| | 0 | | | Port |
| | | D | P | Starboard |
| | M | | | Port |
| | Н | Н | Н | Starboard |
| | S | S | S | Starboard |
| | W | W | W | Starboard |
| | L | | | Starboard |
| | F | F | F | Starboard |
| Finish @ | Υ | Υ | Y | |
| NM | 15.7 | 11.9 | 10.5 | |

| Course 7 Course shorted at E | | | | |
|------------------------------|------|------|-----|-----------|
| Division | 1 | 2 | JAM | Rounding |
| Start @ | E | E | E | |
| | S | S | S | Port |
| | Р | P | Р | Port |
| | 0 | D | D | Port |
| | R | М | | Port |
| | Н | Н | | Starboard |
| | S | S | S | Starboard |
| Finish @ | E | Е | E | |
| NM | 12.8 | 10.3 | 4.2 | |



ATTACHMENT B COURSES & MARKS

| Course 8 | | | | |
|----------|------|------|------|-----------|
| Division | 1 | 2 | JAM | Rounding |
| Start @ | Υ | Υ | Υ | |
| | S | | | Starboard |
| | W | | | Starboard |
| | L | | | Starboard |
| | S | | | Port |
| | Н | Н | Н | Port |
| | R | R | R | Starboard |
| | Р | P | 0 | Starboard |
| | | M | | Port |
| | | Н | | Starboard |
| | S | S | S | Starboard |
| Finish @ | Υ | Υ | Υ | |
| NM | 14.8 | 12.3 | 10.1 | |

| Course 10 (| L) | | | |
|-------------|------|---|-----|-----------|
| Division | 1 | 2 | JAM | Rounding |
| Start @ | F | F | F | |
| | W | N | N | Starboard |
| | В | L | L | Starboard |
| | F | F | F | Starboard |
| | N | N | L | Starboard |
| | В | В | В | Starboard |
| | F | F | F | Starboard |
| Finish @ | Υ | Υ | Y | |
| NM | 10.4 | 8 | 7 | |

| Course 13(l | -) | | | AT ANY ANY |
|-------------|------|-----|-----|------------|
| Division | 1 | 2 | JAM | Rounding |
| Start @ | Υ | Υ | Y | |
| | F | F | F | Port |
| | В | В | L | Port |
| | W | N | N | Port |
| | F | F | F | Port |
| | В | L | L | Port |
| | W | W | W | Port |
| Finish @ | Υ | Υ | Y | |
| NM | 10.9 | 8.6 | 7.7 | |

(L) Light wind course below 10 knots

| Course 9 | | | | |
|----------|------|------|-----|----------|
| Division | 1 | 2 | JAM | Rounding |
| Start @ | N | N | N | |
| | F | F | F | Port |
| | Г | L | L | Port |
| | W | W | Υ | Port |
| | F | F | F | Port |
| | L | L | L | Port |
| | W | Y | Υ | Port |
| | F | F | F | Port |
| Finish @ | N | N | N | |
| NM | 11.6 | 10.2 | 8.8 | |

| Course 12 (| L) | • | | |
|-------------|------|-----|-----|-----------|
| Division | 1 | 2 | JAM | Rounding |
| Start @ | L | L | L | |
| | В | В | В | Starboard |
| | F | F | F | Starboard |
| | W | N | E | Starboard |
| | В | В | В | Starboard |
| | F | F | F | Starboard |
| | W | N | N | Starboard |
| Finish @ | L | L | L | Starboard |
| NM | 10.9 | 7.9 | 6.9 | |

| Course 14(L | .) | • | | |
|-------------|------|-----|-----|-----------|
| Division | 1 | 2 | JAM | Rounding |
| Start @ | E | E | E | |
| | W | W | W | Port |
| | S | S | S | Port |
| | Υ | Y | Y | Starboard |
| | F | F | F | Port |
| | В | | | Port |
| | W | W | N | Port |
| | F | F | F | Port |
| Finish @ | E | E | E | |
| NM | 10.5 | 8.8 | 7.4 | |

| Course 15 | | A STATE OF THE PARTY OF THE PAR | the facility of the last | |
|-----------|----|--|--------------------------|-----------|
| Division | 1 | 2 | J&M | Rounding |
| Start @ | Υ | Υ | Y | |
| | Е | E | E | Port |
| | В | В | L | Starboard |
| | F | F | F | Starboard |
| | W | | | Starboard |
| | N | N | N | Starboard |
| | В | В | L | Starboard |
| | F | F | F | Starboard |
| Finish @ | Υ | Υ | Y | |
| NM | 10 | 8.2 | 6.7 | |



ATTACHMENT B VALMADRE COURSES - DIVISION 1

| COURSE 1 | EAST OR WEST |
|-------------------------------|----------------|
| MARKS | REQUIRED SIDE |
| Start, vicinity of FSC Mark N | |
| Day Buoy | |
| Stanton Buoy | Starboard |
| Burnell Buoy | Port |
| Campbell Buoy | Port |
| Hall Bank | Starboard |
| *ESPT | Starboard |
| Hall Bank ^ | Starboard |
| Harbour Entrance Red A | Port |
| Harbour Entrance Green 1 | Port |
| South Mole Finish | |
| | Approx. 26.5Nm |

| NORTH OR SOUTH |
|----------------|
| REQUIRED SIDE |
| |
| |
| Starboard |
| Starboard |
| Port |
| |
| |

Approx. 27Nm

| COURSE 5 | HEAVY WEATHER |
|--------------------------|---------------|
| MARKS | REQUIRED SIDE |
| South Mole Start | |
| Iso 11m Mark | Starboard |
| Burnell Buoy | Port |
| Campbell Buoy | Port |
| Stanton Buoy ^ | Port |
| Harbour Entrance Red A | Port |
| Harbour Entrance Green 1 | Port |
| South Mole Finish | |
| | Approx 18.5Nm |

| MARKS | REQUIRED SIDE |
|-------------------------------|---------------|
| Start, vicinity of FSC Mark N | J |
| Day Buoy | |
| Fairway Landfall Buoy | Starboard |
| Hall Bank | Starboard |
| Stanton Buoy | Starboard |
| Burnell Buoy ^ | Starboard |
| Harbour Entrance Red A | Port |
| Harbour Entrance Green 1 | Port |
| South Mole Finish | |

| COURSE 4 NORTH EAS | ST OR SOUTH WEST |
|-------------------------------|------------------|
| MARKS | REQUIRED SIDE |
| Start, vicinity of FSC Mark N | l |
| Day Buoy | |
| Stanton Buoy | Starboard |
| Campbell Buoy | Starboard |
| Stanton Buoy | Starboard |
| Burnell Buoy ^ | Starboard |
| Harbour Entrance Red A | Port |
| Harbour Entrance Green 1 | Port |
| South Mole Finish | |
| | Approx. 22Nm |

Approx. 24.9 Nm



^{*} ESPT = Eastern South Passage Transit Beacon

[^] Notify Fremantle Race Control on VHF 72. (Refer SI 12.3)

ATTACHMENT B VALMADRE COURSES - DIVISION 2

| COURSE 1 | EAST OR WEST |
|-------------------------------|----------------|
| MARKS | REQUIRED SIDE |
| Start, vicinity of FSC Mark N | |
| Day Buoy | |
| Stanton Buoy | Starboard |
| Burnell Buoy | Port |
| Hall Bank Beacon | Starboard |
| *ESPT ^ | Starboard |
| Harbour Entrance Red A | Port |
| Harbour Entrance Green 1 | Port |
| South Mole Finish | |
| | Approx. 18.4Nm |

| COURSE 3 | NORTH OR SOUTH | |
|-------------------------------|----------------|--|
| MARKS | REQUIRED SIDE | |
| Start, vicinity of FSC Mark N | | |
| Day Buoy | | |
| Stanton Buoy | Starboard | |
| ISO 11m Mark | Port | |
| Burnell Buoy | Port | |
| Campbell Buoy ^ | Port | |
| Harbour Entrance Red A | Port | |
| Harbour Entrance Green 1 | Port | |
| South Mole Finish | | |
| | Approx. 14.5Nm | |
| | | |

| COURSE 5 | HEAVY WEATHER |
|-------------------------------|---------------|
| MARKS | REQUIRED SIDE |
| South Mole Start | |
| Iso 11m Mark | Starboard |
| Hall Bank Beacon [^] | Starboard |
| Harbour Entrance Red A | Port |
| Harbour Entrance Green 1 | Port |
| South Mole Finish | |
| | Approx. 8Nm |

| COURSE 2 NORTH WEST OR SOUTH EAST | | | | |
|-----------------------------------|----------------|--|--|--|
| MARKS | REQUIRED SIDE | | | |
| Start, vicinity of FSC Mark N | | | | |
| Day Buoy | | | | |
| Fairway Landfall Buoy | Starboard | | | |
| Burnell Buoy | Starboard | | | |
| Hall Bank Beacon | Starboard | | | |
| Burnell Buoy ^ | Starboard | | | |
| Harbour Entrance Red A | Port | | | |
| Harbour Entrance Green 1 | Port | | | |
| South Mole Finish | | | | |
| | Approx. 19.4Nm | | | |

| COURSE 4 NORTH EAST OR SOUTH WEST | | | |
|--|---------------|--|--|
| MARKS | REQUIRED SIDE | | |
| Start, vicinity of FSC Mark N | l | | |
| Day Buoy | | | |
| Stanton Buoy | Starboard | | |
| Burnell Buoy | Starboard | | |
| Stanton Buoy | Starboard | | |
| Burnell Buoy ^ | Starboard | | |
| Harbour Entrance Red A | Port | | |
| Harbour Entrance Green 1 | Port | | |
| South Mole Finish | | | |
| | Approx. 11Nm | | |





^{*}ESPT = Eastern South Passage Transit Beacon

[^] Notify Fremantle Race Control on VHF 72. (Refer SI 12.3)

ATTACHMENT B VALMADRE COURSES - DIVISION 6 J&M

| COURSE 1 | EAST OR WEST |
|-------------------------------|---------------|
| MARKS | REQUIRED SIDE |
| Start, vicinity of FSC Mark N | |
| Day Buoy | |
| Stanton Buoy | Starboard |
| Burnell Buoy | Port |
| Campbell Buoy ^ | Port |
| Harbour Entrance Red A | Port |
| Harbour Entrance Green 1 | Port |
| South Mole Finish | |
| | Approx 14.5Nm |

| COURSE 2 NORTH WEST OR SOUTH EAST | | | | |
|-----------------------------------|---------------|--|--|--|
| MARKS | REQUIRED SIDE | | | |
| Start, vicinity of FSC Mark N | ١ | | | |
| Day Buoy | | | | |
| Fairway Buoy | Starboard | | | |
| Burnell Buoy ^ | Starboard | | | |
| Harbour Entrance Red A | Port | | | |
| Harbour Entrance Green 1 | Port | | | |
| South Mole Finish | | | | |
| | Approx 17Nm | | | |
| | | | | |

| COURSE 3 | NORTH OR SOUTH | |
|-------------------------------|----------------|--|
| MARKS | REQUIRED SIDE | |
| Start, vicinity of FSC Mark N | | |
| Day Buoy | | |
| Stanton Buoy | Starboard | |
| Hall Bank Beacon | Port | |
| Campbell Buoy [^] | Port | |
| Harbour Entrance Red A | Port | |
| Harbour Entrance Green 1 | Port | |
| South Mole Finish | | |
| | | |
| | Approx. 13.5Nm | |

| COURSE 4 NORTH EAST OR SOUTH WEST | | | |
|-----------------------------------|---------------|--|--|
| MARKS | REQUIRED SIDE | | |
| Start, vicinity of FSC Mark N | | | |
| Day Buoy | | | |
| Stanton Buoy | Starboard | | |
| Hall Bank Beacon | Starboard | | |
| Stanton Buoy | Starboard | | |
| Hall Bank Beacon [^] | Starboard | | |
| Harbour Entrance Red A | Port | | |
| Harbour Entrance Green 1 | Port | | |
| South Mole Finish | | | |
| | Approx. 9.7Nm | | |

| COURSE 5 | HEAVY WEATHER |
|--------------------------|---------------|
| MARKS | REQUIRED SIDE |
| South Mole Start | |
| Iso 11m Mark | Starboard |
| Hall Bank Beacon ^ | Starboard |
| Harbour Entrance Red A | Port |
| Harbour Entrance Green 1 | Port |
| South Mole Finish | |
| | Approx. 8Nm |





[^] Notify Fremantle Race Control on VHF 72. (Refer SI 12.3)

ATTACHMENT B COURSES & MARKS

FSC MARKS

| Mark | Latitude | Longitude |
|------|--------------|---------------|
| В | 32° 03.502'S | 115° 44.055'E |
| D | 32° 06.900'S | 115° 43.800'E |
| Е | 32° 04.350'S | 115° 43.550'E |
| F | 32° 04.850'S | 115° 43.600'E |
| Н | 32° 06.700'S | 115° 42.250'E |
| L | 32° 03.800'S | 115° 43.500'E |
| М | 32° 05.900'S | 115° 43.800'E |
| N | 32° 04.000'S | 115° 42.600'E |
| 0 | 32° 06.900'S | 115° 45.000'E |
| Р | 32° 06.900'S | 115° 42.700'E |
| R | 32° 05.500'S | 115° 44.900'E |
| S | 32° 05.127'S | 115° 41.789'E |
| W | 32° 04.000'S | 115° 41.600'E |
| Υ | 32° 04.600'S | 115° 42.500'E |

NAVIGATION MARKS

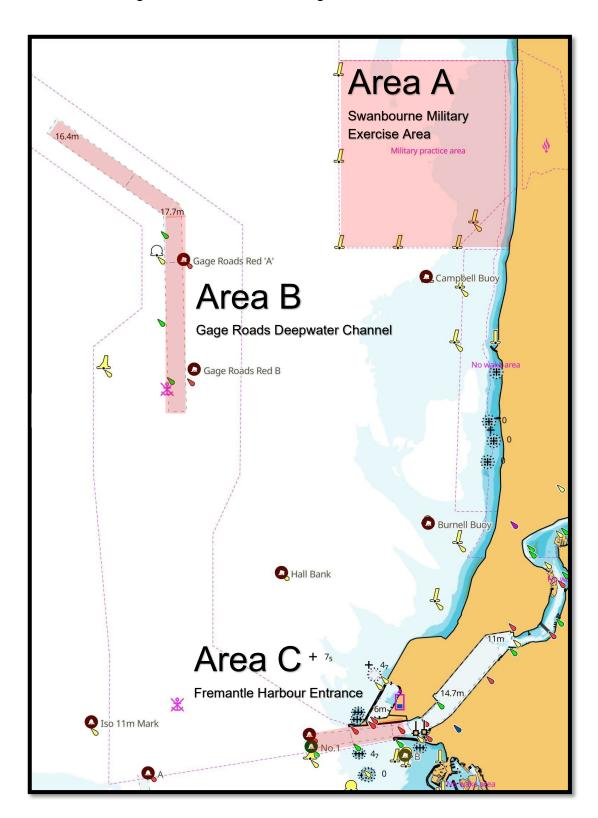
| Mark | Abbrev. | Latitude | Longitude |
|--|---------|--------------|---------------|
| Beagle Rocks Mark | | 32° 03.600'S | 115° 43.600'E |
| Burnell Buoy | | 32° 01.397'S | 115° 44.304'E |
| Campbell Buoy | | 31° 59.207'S | 115° 44.300'E |
| Challenger Passage Eastern Lead Marker | CPELM | 32° 08.731'S | 115° 40.254'E |
| Cockburn Sound Channel Marker 'A' | CSC A | 32° 03.663'S | 115° 41.307'E |
| Cockburn Sound Channel Marker No.10 | CSC10 | 32° 07.455'S | 115° 42.038'E |
| Cockburn Sound Channel Marker No.9 | CSC 9 | 32° 07.120'S | 115° 41.966'E |
| Cockburn Sound Channel Marker No.12 | CSC 12 | 32° 08.160'S | 115° 42.185'E |
| Eastern South Passage Transit Beacon | ESPT | 32° 01.158'S | 115° 37.671'E |
| Fairway Landfall Buoy | | 31° 57.148'S | 115° 38.841'E |
| Hall Bank Beacon | | 32° 01.845'S | 115° 42.734'E |
| Iso 11m Mark | | 32° 03.200'S | 115° 40.700'E |
| Jervoise Bay North Cardinal | JBNC | 32° 08.907'S | 115° 45.020'E |
| Mewstone Day Buoy | | 32° 05.200'S | 115° 39.000'E |
| South Transit 1 | | 32° 08.700'S | 115° 42.400'E |
| South Transit 2 | | 32° 09.200'S | 115° 42.500'E |
| Stanton Buoy | | 32° 03.301'S | 115° 39.498'E |

WGS84 Datum DDD MM.MMM



ATTACHMENT C OBSTRUCTIONS

The following areas A, B & C are designated as obstructions. Refer SI. 9.





ATTACHMENT D HEAVY WEATHER COURSE START

1. COMMUNICATION WITH COMPETITORS

The Race Committee will advise the selection of the Heavy Weather Course by posting a Notice to Competitors on the ONB by 1800 the day before. This notice will also be sent via SMS to all skippers.

SIGNALS MADE ASHORE

The numeral pennant corresponding to the Heavy Weather Course will be displayed from the main flag mast on the lawn at the western side of the Clubhouse by 1800 the day before the race.

3. CLASS FLAG

- 3.1. The Class flag for Heavy Weather Course for all Divisions is a white flag.
- 3.2. Boats shall display their assigned Class flag i.e Div 1,2,3 or 6. Refer SI. 7 Class Flags

SCHEDULE

The start for all Divisions will be at the first scheduled start of the day. Refer SI 6. Schedule of Races.

THE START

- 5.1. Races will be started using RRS 26 with the warning signal made 5 minutes before the starting signal.
- 5.2. Boats shall start in accordance with the following race signals:

| Minutes before starting signal | Visual Signal | Sound Signal | Means |
|--------------------------------|---|--------------|--------------------|
| 10 | Orange Flag | One | On Station |
| 5 | Class Flag & Numeral Pennant | One | Warning signal |
| 4 | Flag P | One | Preparatory Signal |
| 1 | Flag P removed | One long | One minute |
| 0 | Class Flag & Numeral Pennant removed | One | Starting signal |

5.3. Starting Window

- 5.3.1. From the time of the starting signal, boats will have 20 minutes to start. This enables boats to time their start safely in heavy weather conditions. This changes SI.10.3
- 5.3.2. The time difference between a boat's actual start time and the starting signal will be subtracted from the boat's finishing time to calculate their elapsed time.
- 5.3.3. A boat that does not start within the starting window will be scored Did Not Start without a hearing. This changes RRS A5.1 and A5.2.

5.4. **General Recalls**

There will be no General Recalls.







ATTACHMENT D HEAVY WEATHER COURSE START

5.4. Starting Line

The starting line is between FSC Mark B at the port end and a staff displaying an orange flag ashore at the starboard end, approximately 150m east of South Mole Lighthouse. Boats shall start in a westerly direction. See diagram below.

